

Charlton Village All Year-Round Riding Route

Public Bridleway & Permitted Pass Route

Point A Bridleway Entry from Vicarage Lane

Grid ST 96559 895

Reference Latitude: 51.604332, -

2.0510745

What3Words: unites.jokers.expensive Address (near): Vicarage Lane, Hankerton,

Charlton, Wiltshire, SN16 9DN



Point B Bridleway Entry from Tetbury Lane

Grid Reference

Latitude

What3Words:

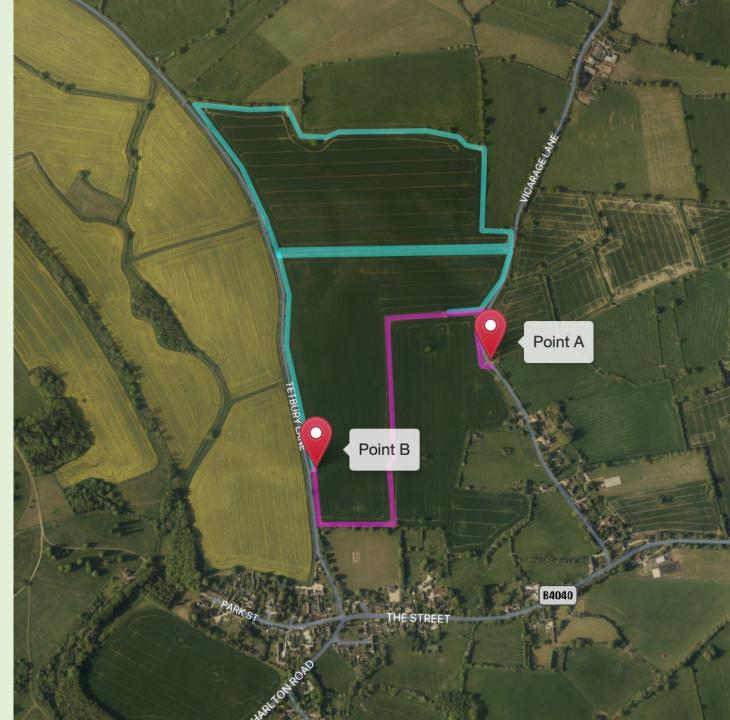
Address (near):

Vicarage Lane, Hankerton, Charlton,

Wiltshire, SN16 9DN, Postcode (nearest):

SN16 9DN







Crudwell South CHARLTON PARK All Year-Round Riding Route

Public Bridleway & Permitted Pass Route

Point C Entry from near Tetbury Lane

Grid Reference: ST955905

Latitude & Longitude: 51.613593, -

2.0658159

What3Words: subplot.modes.nation Address (near): Hankerton, Charlton,

Wiltshire, SN16 9LE



Point D Entry from Crduwell Road (A429)

Grid Reference: ST947910

Latitude & Longitude: 51.618063, -

2.0768344

What3Words: adjusted.morphing.notice Address (near): The Street, Crudwell,

Charlton, Wiltshire, SN16 9EU







Gilboa All Year-Round Riding Route

Public Bridleway & Permitted Pass Route

Point E Entry from near Tetbury Lane

Grid Reference: ST925914

Latitude, Longitude (decimal): 51.621560, -

2.1091175

What3Words: reverted.trader.restore Address (near): Brokenborough, Charlton,

Wiltshire, SN16 9SP



Point F Entry from the B4104

Grid Reference: ST919902

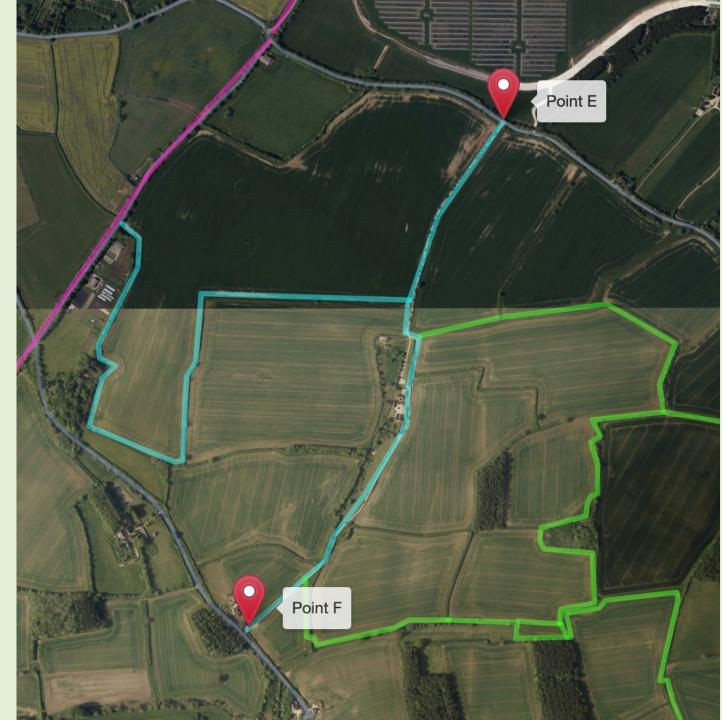
Latitude, Longitude (decimal): 51.611301,

-2.1174002

What3Words: belief.edicts.rent

Address (near): B4014, Long Newnton, Cotswold, Gloucestershire, SN16 0HU







Brokenborough North Summer Only and All Year Riding Route

Public Bridleway, Permitted Summer Only Pass Route & Permitted All Year Round Pass Route

Point G Entry from Crudwell Road (A429)

Grid Reference: ST940894

Latitude, Longitude (decimal): 51.603439, -

2.0868874

What3Words: embers.eradicate.bleaker Address (near): Crudwell Road, Charlton,

Wiltshire, SN16 9RX



Point H Entry from Crudwell Road (A429)

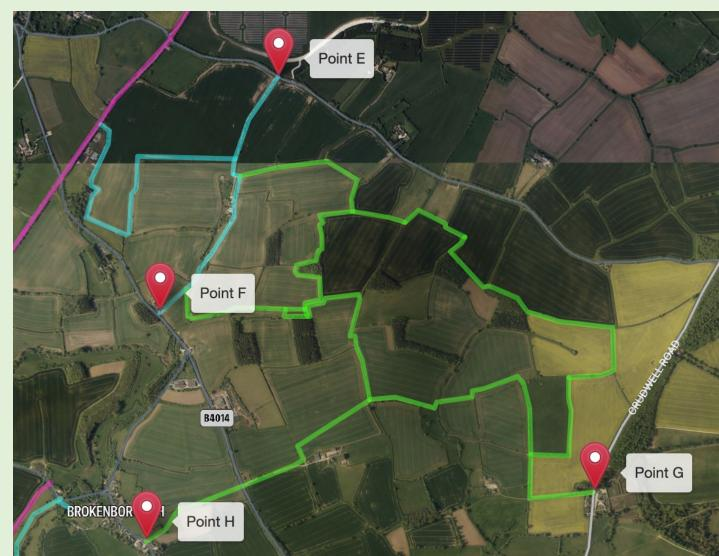
Grid Reference: ST918891

Latitude, Longitude (decimal): 51.601320, -

2.1183658

What3Words: teams.roadshow.shark Address (near): Brokenborough Road, Brokenborough, Wiltshire, SN16 0JA







Brokenborough South Part 1 All Year Riding Route

Public Bridleway, Permitted All Year Round Pass Route

Point I Near brokenborough Farm

Grid Reference: ST914893 Latitude, Longitude (decimal):

51.603199, -2.1244812

What3Words: original.wealth.skunks Address (near): Brokenborough Farm, Brokenborough, Wiltshire, SN16 OHY



Point J entry from Brokenborough Road

Grid Reference: ST920885 Latitude, Longitude (decimal):

51.595921, -2.1155548

What3Words: saturate.takers.modifies Address (near): Brokenborough Road, Brokenborough, Malmesbury, Wiltshire,





Point L entry from Brokenborough Road

Grid Reference: ST909888 Latitude, Longitude (decimal):

51.598161, -2.1319485

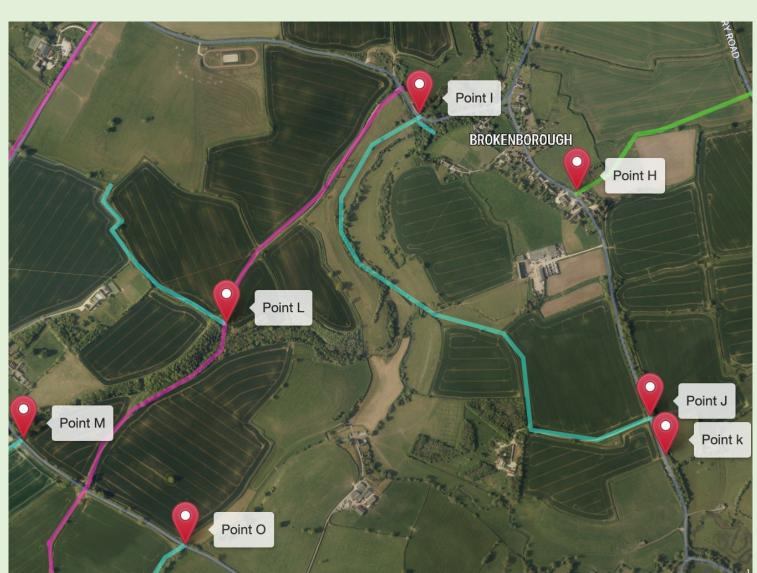
What3Words: whimpered.winter.interest Address (near): Shipton Moyne, GL8



<u>Point K entry from Brokenborough Road suggested</u> parking

Grid Reference: ST921884

What3Words: epidemics.photocopy.dine





Brokenborough South Part 2 All Year Riding Route

Public Bridleway, Permitted All Year Round Pass Route

Point M

Grid Reference: ST904885 Latitude, Longitude (decimal): 51.595388, -2.1398020

What3Words:

tentacles.producing.victor

Address (near): Shipton Moyne,

Cotswold, Gloucestershire GL8



Point N Entry from B4040

Grid Reference: ST898876 Latitude, Longitude (decimal): 51.587870, -2.1482992

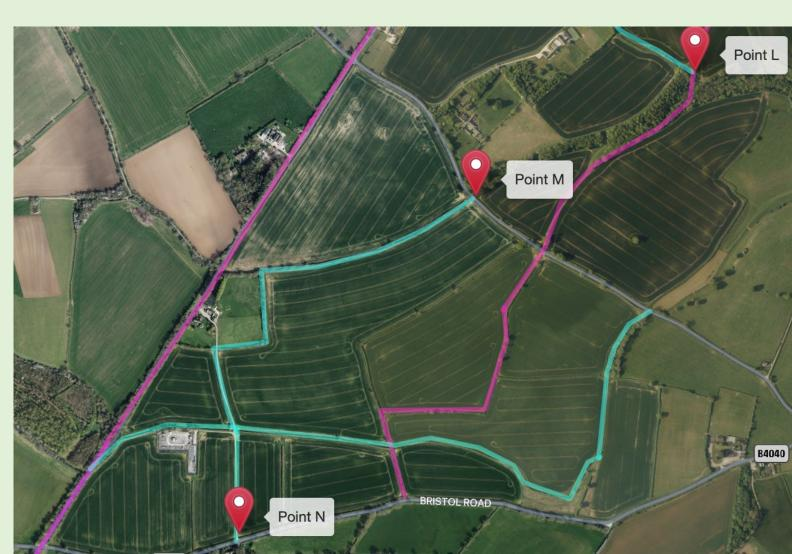
What3Words:

topples.ambitions.lush Address (near): B4040,

Brokenborough, Wiltshire, SN16

ORA







Charlton Park Estate Riding Permit Scheme Summer and Winter Route Maps 2022

